THE NEW ENTRANCE TO MEXICAN PARADISE

⊙ TEPIC, NAYARIT





RIVIERA NAYARIT: THE TREASURE OF THE MEXICAN PACIFIC

Located north from Puerto Vallarta, a destination visited by over 7 million tourists per year; from Punta Mita to San Blas, the most vibrating touristic infrastructure development in the Mexican pacific extends.



- Worlds greatest place 2022 Time Magazine
- Mexico's hottest winter destination Travel & Leisure
- Safe travel stamp The World Travel and Tourism Council
- "Riviera Nayarit has a lot to offer luxury travelers" Travel Weekly
- "Resplendent Riviera Nayarit: A sustainable journey through the mexican coast" Departures International
- Discover Riviera Nayarit's breathtaking ecoturism Luxury Travel Magazine

RIVIERA NAYARIT OFFERS:



OVER 14,000 HOTEL ROOMS.



FINE CUISINE, ART AND CULTURE.



160 KMS OF WARM GOLDEN COASTLINE.



80 NATIONAL AND INTERNATIONAL FESTIVALS AND EVENTS PER YEAR.



75°F AVERAGE WEATHER ALL YEAR ROUND.



WORLD CLASS GOLF COURSES.



780 HOTELS, 4 OF WHICH HAVE DIAMOND CATEGORY.



LUXURY MARINAS.

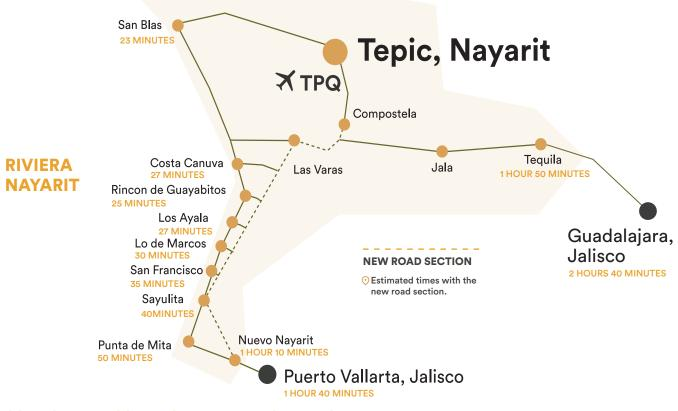
in Mexico.

Thanks to the road infrastructure under construction, which will be completed in 2024, Tepic airport will become the main airport of Riviera Nayarit, located 30 minutes from the coastal area with the greatest Nayarit offers a unique combination of natural and cultural beauty. Beaches are ideal for relaxing and practice development of the country. Its proximity to new tourist developments makes it the closest and most water sports. Their rich cultural heritage is reflected in its colorful towns and traditional festivals. Additionally, efficient gateway. it is known for its rich cuisine and luxury accommodation options, making it a prominent touristic destination




Our airport is also the closest point to the city of Tequila, visited by more than 1.5 million people a year, and on your way to the coast, you will find the magical town of Compostela, a colonial city, which is a must-see.



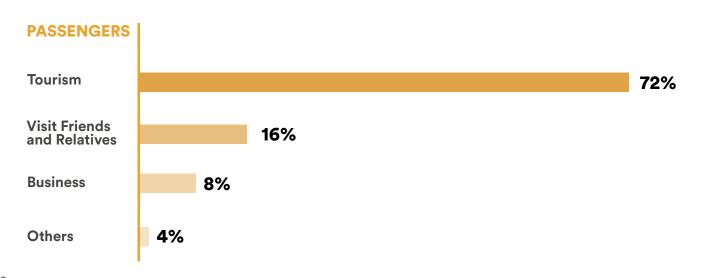


SOME OF THE MOST IMPORTANT DEVELOPMENTS:



NAYARIT'S TOURISM INDICATORS





TYPES OF TOURISTS

18-20 yo	<u>*</u>	iħi	唱	Ø				
21-35 yo	Ž	iħ		÷	Ø	唱		
35-50 yo	₩	<u>*</u>	i		÷	Ø	唱	
51-65 yo	₩	'n		=	Ø	唱		
+65 vo	₩		_	Ø	唱			

LUXURY







ECOTOURISM

CULTURE

ENTERTAINMENT







Nayarit has a unique variety of attractive activities for all sorts of visitors.

Riviera Nayarit has it all!

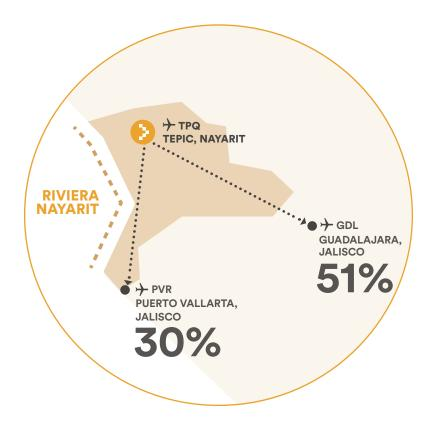




AGE	NATIONAL	INTERNATIONAL
18-24	4.5%	1.2%
25-34	27.4%	11.9%
35-49	49.3%	33.9%
+50	18.9%	53%
35-49	49.3%	33.9%

CURRENT SITUATION

There is a passenger leak through ground transfer to other airports due to insuficccient aerial connectivity.



81%
LOSS OF PASSENGERS

TO OTHER AIRPORTS

PERCENTAGE OF PASSENGERS THAT
USE THE AIRPORTS OF PUERTO VALLARTA
AND GUADALAJARA

25%

GROWTH IN PASSENGER FLOW (1RST SEMESTER 2022 VS 2023)

MODERNIZATION PROJECT

The Airport upgrade will allow greater attraction of passengers, offering a variety of new routes, serving the needs of national and international tourists.

With an investment of 250 million USD, in 2024 the construction works on Riviera Nayarit International Airport will conclude, projected to serve up to 4 million passengers, with world-class infrastructure and services, a safe and reliable operation, cutting-edge technology, in a sustainable way due to its design and planning. The new gateway to a vibrant destination, will become the most convenient way to visit this destination that has everything.



MODERNIZATION OF RIVIERA NAYARIT INTERNATIONAL AIRPORT

→ A WORLD CLASS PROJECT





AEROPUERTO INTERNACIONAL DE LA **RIVIERA NAYARIT**



The new runway configuration will allow to manage and operate flights from Canada, United States and South America and Europe.

IATA Airport Code:

OACI Airport Code:

MMEP

City:

Tepic, Nayarit

Country:

Mexico

Administrative services:

Grupo Aeroportuario Turístico Mexicano

Terminals:

1 Passenger Terminal 1 FBO Terminal

GEOGRAPHIC DATA:

ARP Coordinates: 21 25 09.93N 104 50 33.18W Elevation: 920m/3020ft SNMM Tropical

Average annual temperature: 75°F
Terminal surface: 23,000 m²

GENERAL INFORMATION

OACI Class: 4C
Operation schedule: 07:00-19:00
Operational equipment: A321NEO

FACILITIES

Customs YES
Migration YES
Customs in Health YES
Fito/Zoo sanitary Customs YES

RESCUE

Category 7

RUNWAY 3,100 × 45m

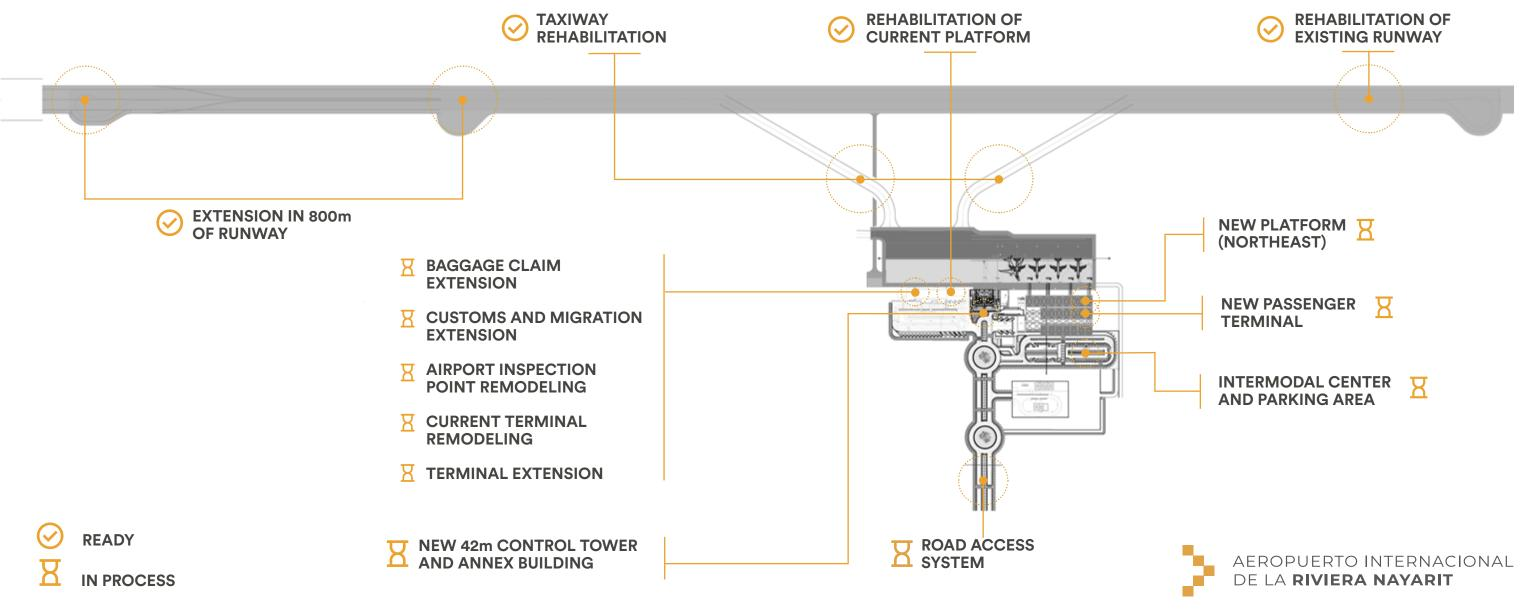
HIRL PAPI RUNWAY 02
HIRL PAPI RUNWAY 20





RIVIERA NAYARIT
INTTERNATIONAL AIRPORT

AIRSIDE AND LANDSIDE PROJECT



2023

LANDSIDE PROJECT

1) NEW TERMINAL BUILDING

Terminal capacity 2-3 million passengers with 2 levels.

2) AEROBRIDGES

Incorporation of new aerobridges as part of the modernization from our airport.

3) COMMERCIAL SERVICES AREA

3,100 m².

4) MULTI MODAL TRANSFER CENTER

Implementation of modal transfer center. This center facilitates the connection between different means of transport.

5) CONTROL TOWER

New 42 mts high control tower.

6) NEW FBO

Adding a new FBO terminal, providing first class service for private and executive planes.

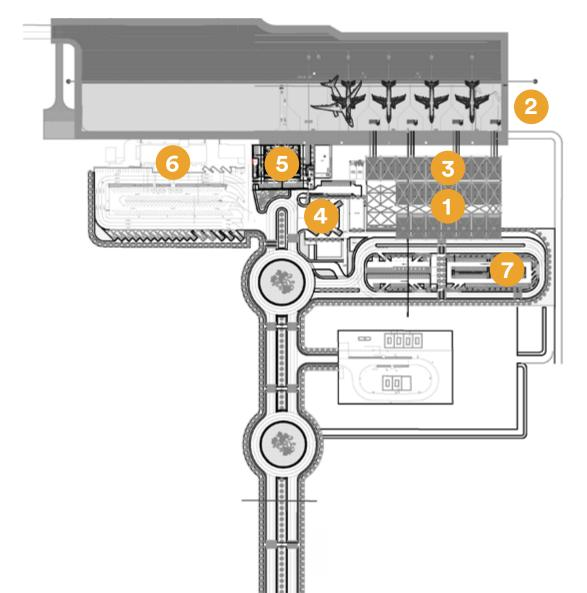
7) NEW CAR RENTAL CENTER

The addition of a Car Rental Facility that will accommodate renown companies such as Hertz, Avis, Budget, among others.

8) AIRPORT HOTEL

100 hotel keys.

With cutting-edge design and planning, the Riviera Nayarit International Airport will offer infrastructure that meets the highest standards of safety, comfort and sustainability in the industry. The efficient terrestrial connection is assured by services that the airport will provide to connect our terminal building with our land terminal located in the Riviera Nayarit.



RIVIERA NAYARIT INTERNATIONAL AIRPORT

RIVIERA NAYARIT INTERNATIONAL AIRPORT WILL INCLUDE:

AMS & PPS (SUPPLIED BY AMADEUS)

ACUS CHECK IN COUNTERS 24

ACUS BOARDING GATES COUNTERS 4

SELF CHECK IN KIOSKS 28

AIRPORT FLIGHT INFORMATION DISPLAY SYSTEM 26

SECURITY

SECURITY SCREENING CHECKPOINT (SSCP) 2 RAPISCAN ORION 920 DX

AUTOMATIC TRAY CARRYING SYSTEM TEKNIK

BAGGAGE HANDLING SYSTEM (BHS) CT RAPISCAN 110 1800/ALSTEF

SECURITY CAMERAS (CCTV)
YES

AIRPORT INFRASTRUCTURE

DESIGN AIRCRAFT A 321 NEO

RUNWAY 3,100 X 45 m

TAXIWAY 2

APRON 8 CAT. C (1 MARS CAT. E)

BOARDING BRIDGE

REMOTE POSSITIONS 4

PAX CAPACITY 4 MILLION PAX

TERMINAL 23,000 m²

CONTROL TOWER (ATC) 42 m HIGH WITH LAST GEN. EQUIPMENT

ICAO CLASSIFICATION 4C

AIRCRAFT RESCUE AND FIRE FIGHTING 7

FOOD COURT

DUTY FREE

VIP LOUNGE

<u>□</u> HOTEL

M DEPARTMENT STORES

EXTERIOR PUBLICITY

OFFICES

TICKET SALE

FREE WIFI

CHILDREN AREA





23

ABOUT US

Aeropuertos Mexicanos (AME), The company was founded for the planning, design, development, commercialization, and operation of airport terminals. The group was created by Mota-Engil México.



Mota-Engil has developed projects in around 50 countries, asserting their technical competence and reputation for excellence, standing out in the construction of various infrastructures such as roads, highways, airports, ports, reservoirs, buildings, railways, electromechanics, foundations and geotechnics, mining services, as well as in construction and maintenance of oil and gas platforms, among others.



As a partner of the new Mexican Touristic Airport Group (GATM), a public and private participation enterprise, AME is focused on the creation of the new generation of Mexican airports with a vision that promotes the highest service standards in the industry.

Our mission is to provide quality services and the best experience to airport users, as well as develop and operate world-class infrastructure in a sustainable way, promoting the balance of responsible development and growth for the benefit of all communities.

Business Model focused on the operation of multiple airports.







AEROPUERTO INTERNACIONAL DE LA **RIVIERA NAYARIT**











